The Western States Rural Transportation Consortium– An Implementers Pooled-Fund to Tackle the Challenges of Rural ITS

Sean Campbell Caltrans Division of Research and Innovation

> Ted Bailey Washington State DOT

> > lan Turnbull Caltrans District 2

Galen McGill Oregon Department of Transportation Doug Galarus Western Transportation Institute Montana State University

Leann Koon Western Transportation Institute Montana State University

David Veneziano Western Transportation Institute Montana State University

NRITS 2012

Session A1: Multi-Agency Collaboration: Leveraging Resources and Improving Services for the Traveling Public

Monday, September 17, 2012

1:00 PM



Overview

- What the WSRTC is and what it does
- Origins and history of WSRTC
- Challenges it addresses
- Benefits it provides
- Incubator and spinoff projects
- Technology Transfer



WSRTC – What it is and does

- Facilitates and enhances safe, seamless travel throughout the western United States
- Promotes innovative partnerships, technologies and educational opportunities to meet these objectives
- Provides collaborative mechanism to leverage research activities in a coordinated manner to respond to rural transportation issues
- Focuses on technology transfer/education and incubator projects centered on the pillars of technology, operations and safety



Origins

- 1991- California Department of Transportation (Caltrans) inquired into rural concerns dealing with advanced transportation technologies
- 1995 Program for Advancing Rural Transportation Technologies (PARTT), a rural ITS scoping study
 - Reviewed advanced transportation technologies, identified issues concerning them, and developed conceptual ideas for future activities
 - Geographic area in Northern California designated a study area to refine the need and application of rural ITS
 - Caltrans and the Oregon Department of Transportation (ODOT) expanded the study area into Southern Oregon to maximize resources, foster cooperation, and investigate feasibility of ITS in a bi-state study area
 - Result was California Oregon Advanced Transportation Systems (COATS)



4

College of

ENGINEERING

Origins

- COATS (1998-2000) Identified several regional needs that ITS could address
- COATS Showcase (2001 2006) Focused on demonstration and evaluation activities
- COATS Phase 3 (2005 2009) Promote technology transfer and coordination
- COATS Phase 4 (2008 2011) Continue technology transfer, initiate incubator project concept
 - Investigate expansion of COATS to include additional states



5

WSRTC History

- June 2009 Informal discussions occur regarding Consortium establishment/expansion of the COATS project/region
- August 2009 Formal discussions between COATS members of expansion/consortium development result in agreement to pursue development of WSRTC
- August 2009 October 2009 Development of Consortium charter and mission/vision/goals documents undertaken
- November 2009 Formal discussion between potential consortium members regarding charter and mission/vision/goals documents, intended roles and responsibilities, etc. occurs. All parties agree to move forward in formalizing Consortium
- February 2010 Follow-up discussions on Consortium documents occur; Year 1 incubator projects are discussed,
- April, 2010 Scopes of Work completed for incubator projects

College of

ENGINEERING



Challenges Addressed

- Tighter agency and research budgets reducing opportunities to conduct technology, safety and operational research aimed at rural transportation
- Projects must be justified, often requiring an initial proof-ofconcept
- Research involving multiple agencies likely to be of interest and transferable to others
 - Mechanism to promote results and share developed products does not exist
- Need existed for agencies to partner and leverage research funding, share technical findings and products, and promote educational opportunities
- The WSRTC addresses these challenges through collaboration

ENGINEERING



7

Mission and Vision

- Mission: The WSRTC shall provide a collaborative mechanism to leverage research activities in a coordinated manner to respond to rural transportation issues among western states related to Technology, Operations and Safety.
- Vision: The WSRTC shall promote innovative partnerships, technologies and educational opportunities to facilitate and enhance safe, seamless rural travel throughout the western United States.



Goals and Benefits

- Provide a framework to leverage research and promote collaboration in solving rural transportation issues.
- To leverage research resources related to rural issues concerning technology, operations and safety.
- Provide technology solutions in the form of technology transfer to rural areas and training on a regular basis.
- Recycle and reuse existing research, applying its results to rural issues.
- Development of a rural western states integrated corridor management system to improve seamless, coordinated and safe transportation to the public.
- Continued fostering of tech transfer activities through venues such as the Western States Forum



WSRTC Incubator Projects

Radar Speed Signs deployment guidance •

ENGINEER

- Evaluation of the Fredonyer Pass icy curve warning • system
- Analysis and recommendations for optimization and deployment of web-based projects
- Survey of western states safety warning devices (ongoing)
- Regional Integrated Corridor Management planning (ongoing)
- Bluetooth and other passive ID technologies for weather-• related rural travel times (upcoming)

10



Safety Warning Device Survey

- Focused on western states CA, OR, WA, ID, NV, UT, AZ, NM, CO, WY, MT, AK
- Ex. Intersection or curve warning systems, work zone safety systems, etc.
 - Identify location, function/purpose, components, effectiveness, and other info
- Seeking contacts from above states to interview and obtain information
 - Please see us after the session or send contact information to <u>david.veneziano@coe.montana.edu</u>

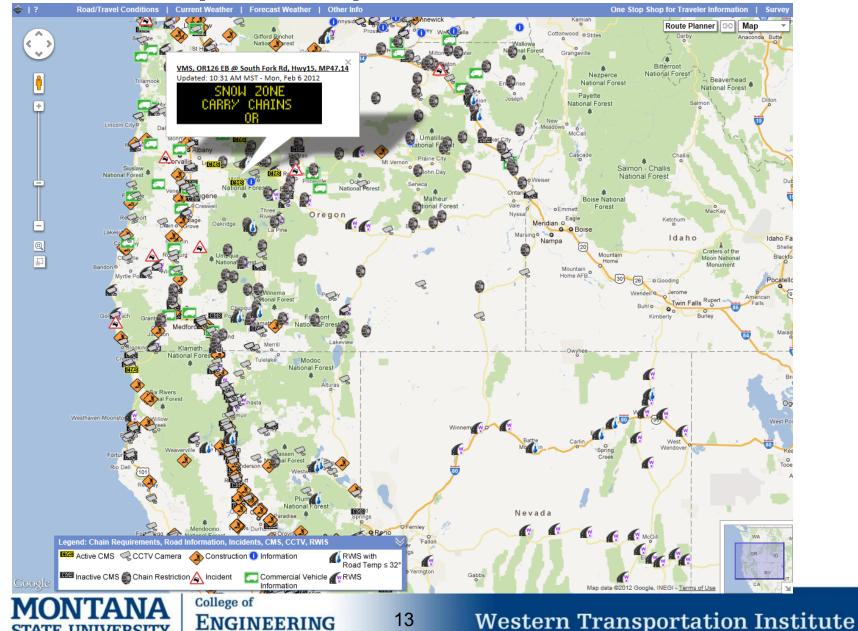


Spinoff Projects

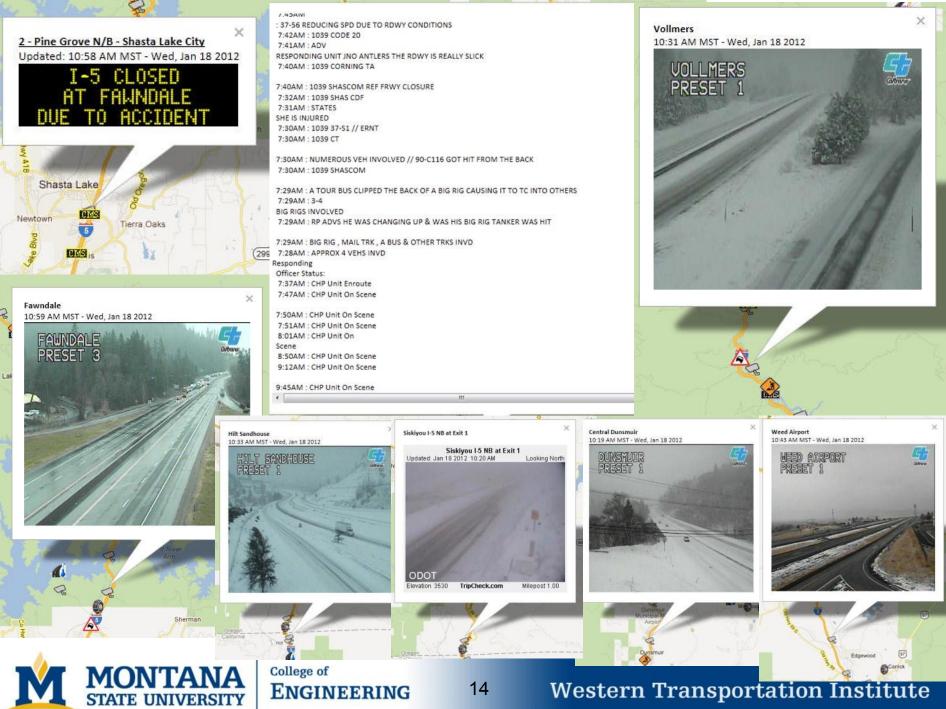
- One Stop Shop for Rural Traveler Information
- WeatherShare
- Integration of Aviation AWOS with RWIS
- Automated Safety Warning Controller
- Redding Responder
- Professional Capacity Building (PCB) for Communication Systems




One Stop Shop: http://oss.weathershare.org/



STATE UNIVERSITY



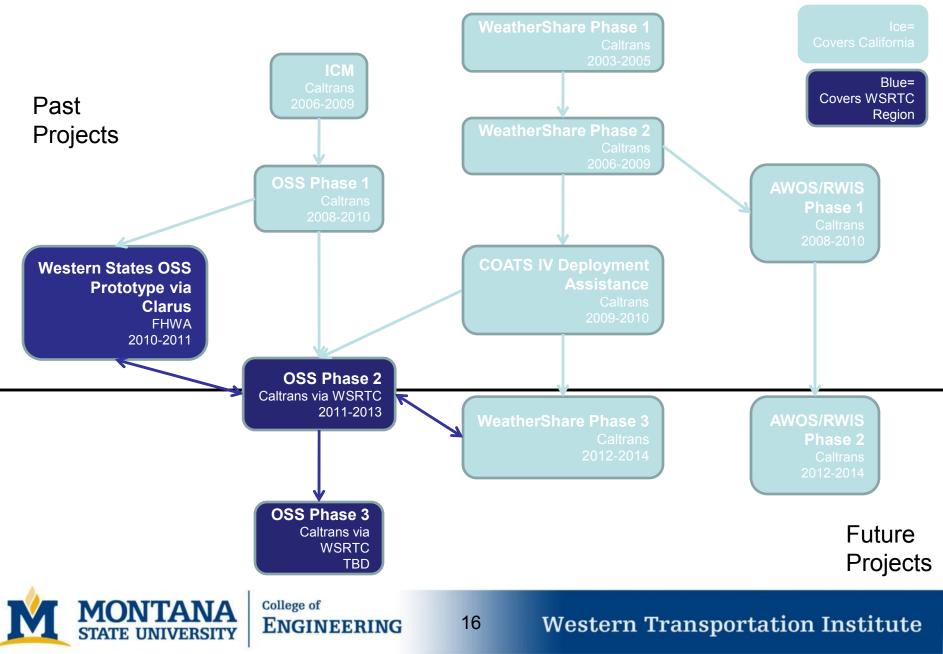




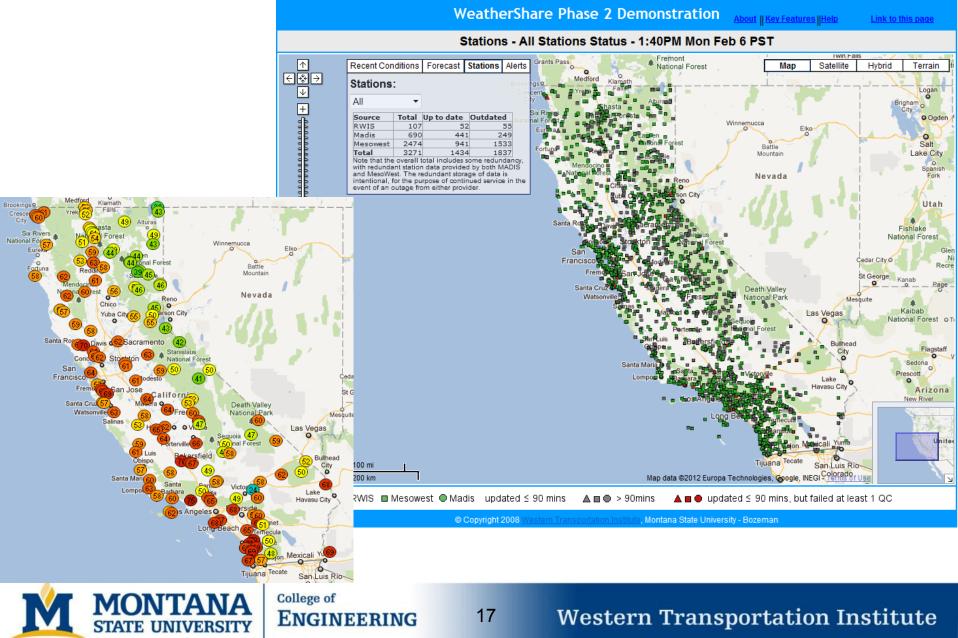
College of ENGINEERING

15

Prior and On-Going Investment in OSS



WeatherShare: http://www.weathershare.org/

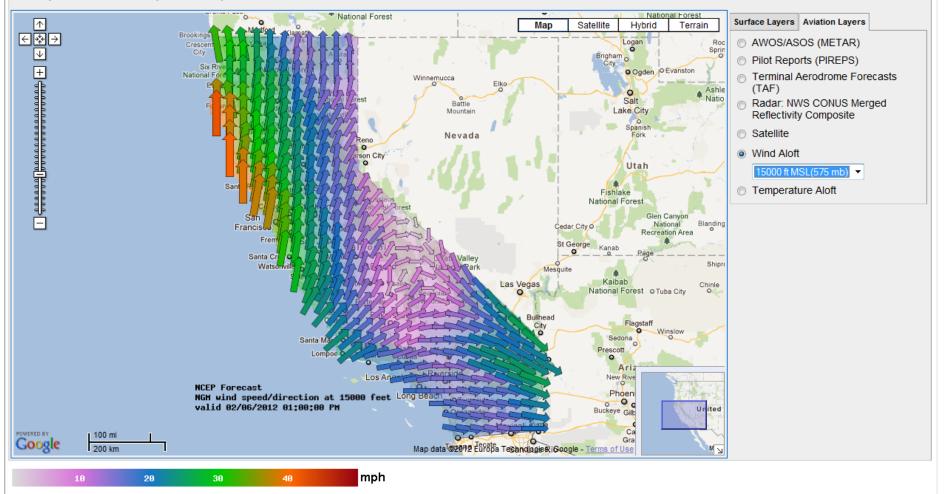


Integration of Aviation AWOS with RWIS

Integration of Aviation Automated Weather Observation Systems(AWOS) with Roadside Weather Information System(RWIS) Demonstration

Map About

Wind Speed/Direction Aloft (15000ft MSL) - 1:00PM Mon Feb 6 PST



© Copyright 2009 Western Transportation Institute, Montana State University - Bozeman

College of

ENGINEERING



18

Automated Safety Warning Controller





College of ENGINEERING

19

Redding Responder

😸 Responder Incident Organizer

Redding Responder Incident Organizer

Summary Mapping Photos Weather Sketches Messaging Incident Closed Responder Summary: Date: 2/26/2004 Organization: Caltrans -Time: 08 : 35 AM District: 2 • Observer: Responder Set to Current Date Time Description: Add Timestamp to Description Rockslide 1.5 miles west of Pulga. Includes more than 200 yards of material including some weighing well over 200 tons. Facility: Lane blocked • Incident Type: Rockslide/ Mudslide Location: Latitude: 39.77621 Longitude: ex: -121.45579 -121.45579 Reset with Update using entered Lat Lon Road / Address: SR-70, Oroville, CA 95965 Mile Marker / BUT 70 39.52 Landmark: City: State: California Butte County:

Maps and Location Data Set to Current Location





🔡 Responder Incident Organizer

Redding Responder Incident Organizer

	and the second second second	eather Sketches			
Add Blank Sketch	Remove Sketch	Erase Ink U	ndo Last		
sketch 1 sketch 2	sketch 3 sketch 4	sketch 5 sketch 6 sk	etch 7 sketch 8 ske	tch 9	
Description: Re	ative size of slide				
	open	A CAR	1 Ale	6246	Pen Color:
1 Law	lest	The second	200	A second	
The second	No. of Street,	4	SMAL	38	
		165	4.7 <u>2</u>		
222 00		11			🔽 email
41	MEAT	No. No.	e de	- Just	
PANE	DAMAGE	23	and the second second	Alt a	
0	70	20	5	Care and	
¥		11			
			- MARKAN SAR		N HERE &
etch 3	State of the				hall be
	Stand L		CAR AR SI	A CONTRACTOR	- de
			- KE 44 18 - 18	and the second second	2





College of ENGINEERING

20



Professional Capacity Building (PCB) for Communication Systems





College of ENGINEERING

21

Technology Transfer

- Western States Rural Transportation Technology Implementers Forum (WSRTTIF)
- Consortium Website
- NRITS, etc.



Western States Rural Transportation Technology Implementers Forum (WSRTTIF)





College of ENGINEERING

23

Awards

- ITS America 2007
 - Finalist: Best New Product, Service or Application
 - Redding Responder Project
- National Rural Intelligent Transportation Systems (NRITS) Conference 2010
 - Winner: Best of Rural ITS Awards Best New Innovative Product, Service or Application
 - Responder System
- National Rural Intelligent Transportation Systems (NRITS) Conference 2012
 - Winner: Best of Rural ITS Awards Best New Innovative Product, Service or Application

24

Western States Rural Transportation Technology Implementers Forum



For further information ... please visit http://www.westernstates.org/



STATE UNIVERSITY

Disclaimer

The contents of this presentation reflect the views of the authors, who are responsible for the facts and the accuracy of the data herein. The contents do not necessarily reflect the official views or policies of the various member States, their respective Departments of Transportation or the Federal Highway Administration. This information does not constitute a standard, specification, or regulation. This information is not intended to replace existing agency mandatory or advisory standards, nor the exercise of engineering judgment by licensed professionals.

26



Acknowledgements

- California Department of Transportation
- Nevada Department of Transportation
- Oregon Department of Transportation
- Washington Department of Transportation



Questions



28